

Proudly Operated by Battelle Since 1965

# Preliminary Assessment of Hydropower and Environmental Opportunities in the Bighorn Basin

Jerry Tagestad<sup>1</sup>, Kyle Larson<sup>1</sup>, Corey Duberstein<sup>1</sup>, Simon Geerlofs<sup>1</sup>, Ryan McManamay<sup>2</sup>, Chris Derolph<sup>2</sup>, and Mark Bevelhimer<sup>2</sup> <sup>1</sup> Pacific Northwest National Laboratory, Richland, WA

<sup>2</sup> Oak Ridge National Laboratory, Oak Ridge, TN

#### **DOE Basin Scale Opportunity Assessment Initiative**



Proudly Operated by Battelle Since 1965

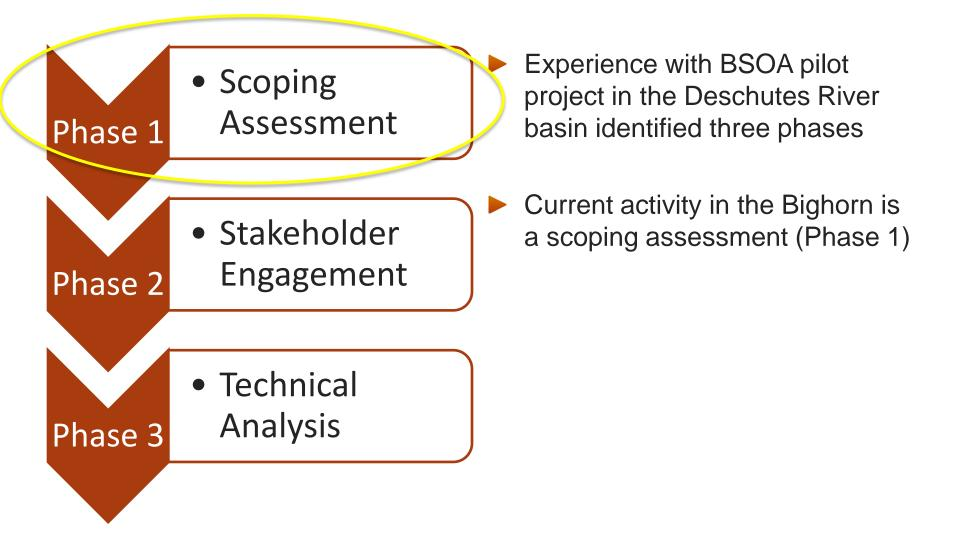
GOAL: Develop and implement an integrative approach for the assessment of hydropower and environmental opportunities at a river-basin scale

- Action item in the 2010 MOU for Hydropower among DOE, USBR, and USACE
- Emphasize sustainable, lowimpact small hydropower while identifying opportunities for environmental improvements
- Collaborative effort between PNNL and ORNL



#### Background





#### **Phase 1 Objectives**



- Rapidly identify type, location, and potential capacity of hydropower opportunities
  - ORNL's National Hydropower Asset Assessment Program (NHAAP)
  - USBR Hydropower Assessments
- Rapidly identify relevant environmental issues & their location
  - List common issues that may be affected by hydropower
  - Acquire available data from key stakeholders, GIS data repositories, NHAAP, and literature
- Define criteria that may preclude development
- Define criteria for identifying potential positive interactions
- Test approach in Connecticut, Roanoke, and Bighorn river basins

# **Terminology**



#### Opportunity

- Possible action for hydropower development or environmental improvement
- Hydropower examples:
  - Powering a non-powered dam, efficiency improvements, new development, in-canal/in-conduit opportunities
- Environmental examples:
  - Flow restoration, fish passage, water quality, recreation, etc.

#### Complementary hydropower-environmental opportunity:

Situation in which an existing environmental issue can be improved, either directly or indirectly, as a result of or in conjunction with a hydropower development action

# **Direct vs. Indirect Opportunities**



**Direct Opportunity Indirect Opportunity** Non cause-and-effect Spatially explicit, direct environmental opportunity Definition environmental effect of a associated with a hydropower hydropower action action Can occur near or far from Within the upstream & Spatial extent project, but should be within downstream "extent" of a project same watershed Applicability NPD All hydro opportunity types Installing/improving fish Can include direct opportunities elsewhere in the passage Operational effects on basin Examples dissolved gases Land or habitat acquisition Meeting environmental flow Environmental restoration requirements Other mitigation actions Providing recreational access





- Mechanism by which an opportunity is realized depends on a suite of factors that would be examined in later phases of development
  May be direct effect, regulatory requirement, voluntary, etc.
- Emphasis on low impact hydropower and environmental opportunities
  Negative effects would be examined in later phases
- Opportunities are treated equally
  Value is assigned by stakeholders

# **Hydropower Opportunities**



- Four types of opportunities
  - Non-powered dams (NPD)
  - New site development (NSD)
  - Efficiency improvements at existing powered dams (PD)
  - In-canal/In-conduit

Data sources

- ORNL National Hydropower Asset Assessment Program (NHAAP)
- USBR existing dam & conduit assessments
- Other basin-specific conduit assessments

### **Environmental Issues**



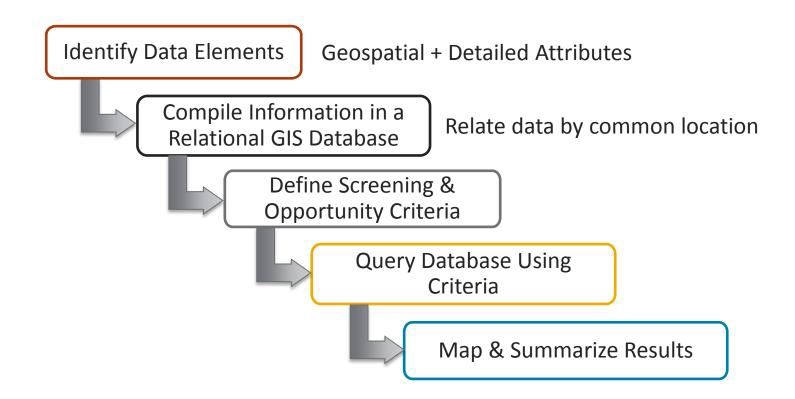
- Five categories of issues
  - Water Quality
  - Fish Interactions
  - Aquatic Habitat
  - Hydrology & Hydraulics
  - Other

- Data sources
  - Watershed planning documents
  - Stakeholder reports
  - Environmental Impact Statements
  - Water-quality certifications
  - Regulatory filings for hydropower projects
  - Nationally and regionally available environmental data





Geospatially-driven data model that facilitates identification of complementary hydropower-environmental opportunities



### **Screening Criteria**



Screening Criteria

- NPD & in-canal potential capacity < 0.1 MW</p>
- NSD potential capacity < 1.0 MW</p>
- Intersects Wild & Scenic River or GAP Status 1 or 2 protected lands
- Intersects Critical Habitat or T&E species habitat

Hydropower Opportunity Type	Number Examined	Number Retained (after screening)	Potential New Capacity (MW)
Powered Dams*	4	4	3.0
Non-powered Dams	143	4	9.6
New Stream Reaches	204	159	368.7
In-canal Sites	120	48	35.8

\* Screening criteria was not applied to existing powered dams because they are already licensed and presumably meet our criteria.

# **Potential Complementary Opportunities**



#### Direct\*

- Manage flow to mitigate impaired water quality
- Manage flow to mitigate hydrologic disturbance
- Manage flow to improve/maintain existing whitewater/paddling recreation
- Manage flow to maintain highquality trout fisheries

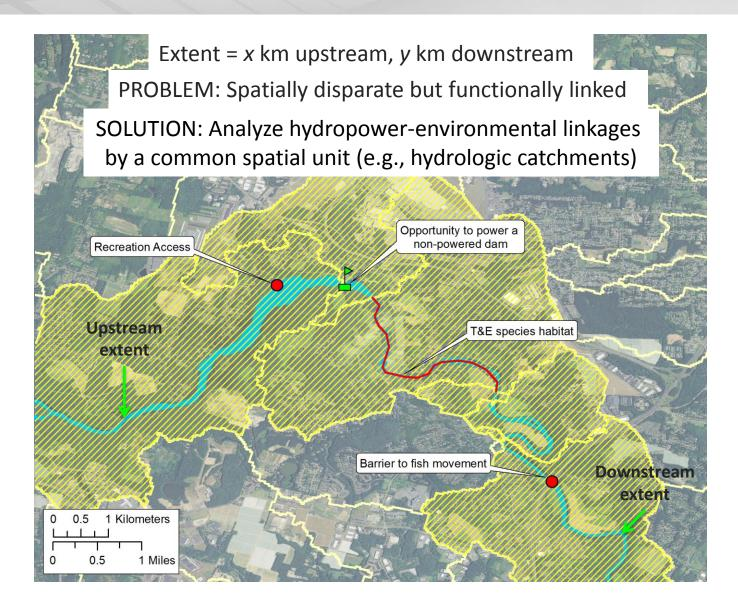
- Indirect
  - Impaired water quality
  - Hydrologic disturbance
  - Whitewater recreation
  - High-quality trout fisheries
  - Instream flow filing
  - Potential canal entrainments

\*Most hydropower types, with the exception of NPDs, were not considered applicable to the set of direct complementary opportunities explored in the preliminary assessment because there is greater uncertainty regarding potential positive effects.

# **Identifying Direct Opportunities**



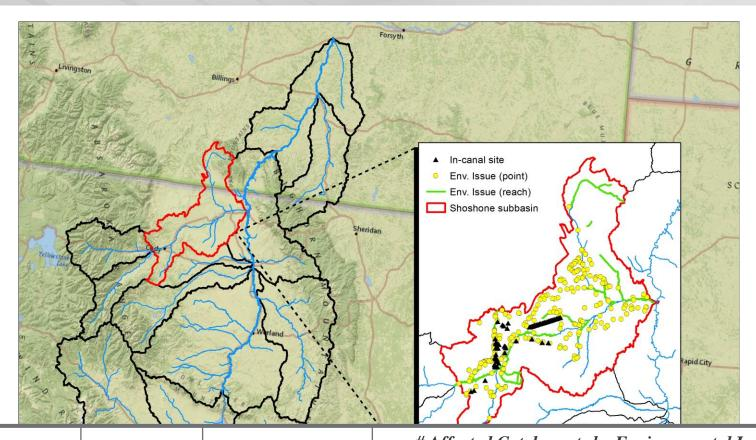
Proudly Operated by Battelle Since 1965



# **Identifying Indirect Opportunities**

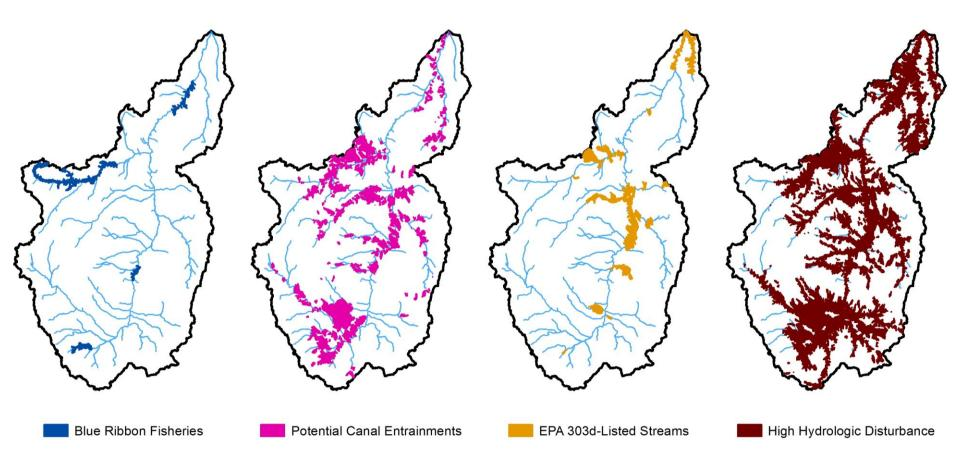


Proudly Operated by Battelle Since 1965



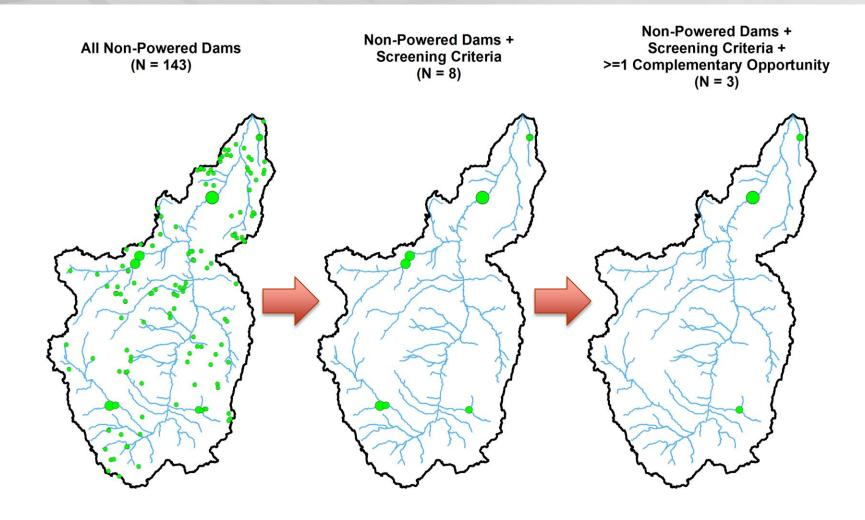
Sub-Basin	In-canal Hydro Opps	Total Capacity (MW)	#Affected Catchments by Environmental Issue			
			Water Quality	Hydrologic Disturbance	Potential Entrainment	Recreation
Shoshone	33	13.5	68	574	187	59
Greybull	5	12.5	638	1119	185	28
Nowood	0	0	11	188	44	20

# **Summary of Key Environmental Issues**



# **Non-Powered Dam Opportunities**

Pacific Northwest NATIONAL LABORATORY Proudly Operated by Ballelle Since 1965



Potential Capacity (MW) • 0.00 - 0.10 • 0.11 - 0.40 • 0.41 - 1.06 • 1.07 - 9.20

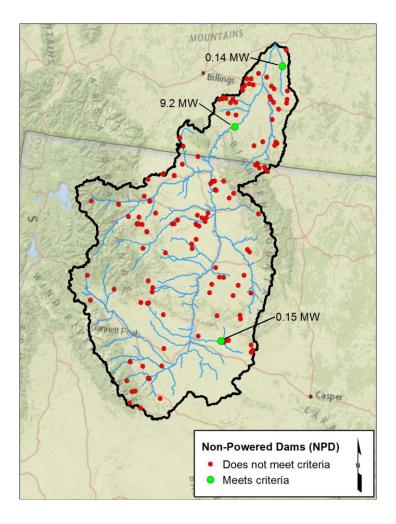
# **NPD Direct Complementary Opportunities**



Proudly Operated by Battelle Since 1965

Complementary Opportunity Description	Number	MW
Provide better flow management in downstream reaches with water quality impairment.	2	9.3
Provide better flow management in downstream reaches with high hydrologic disturbance.	3	9.5
Provide better flow management in whitewater/paddling reaches below dam.	0	0
Provide better flow management in downstream reaches with high-quality trout fisheries.	1	9.2
Total number of sites/MW that have at least one potential environmental opportunity**	3	9.5

\* The total number of sites and megawatts is not equal to the sum of the rows above because some sites may have more than one complementary opportunity.



# **NSD & In-canal Hydro Opportunities**

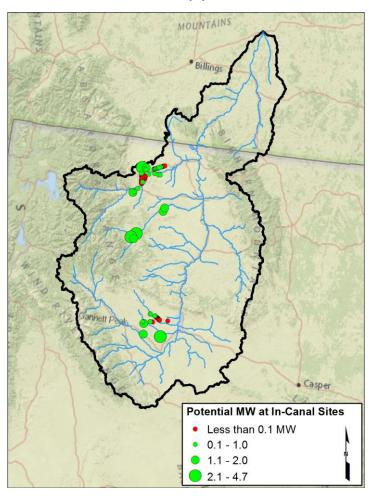


MOUN Billing Casper Potential MW at NSD Sites Did not meet criteria **EE** 6.1 - 9.5 9.6 - 11.9 0.7 - 2.4 2.5 - 6.0 12.0 - 21.6

New Stream Reach Opportunities\*

\* NSD sites (N=159) are aggregated to HUC-12 drainages (N=44)

#### **In-Canal Opportunities**

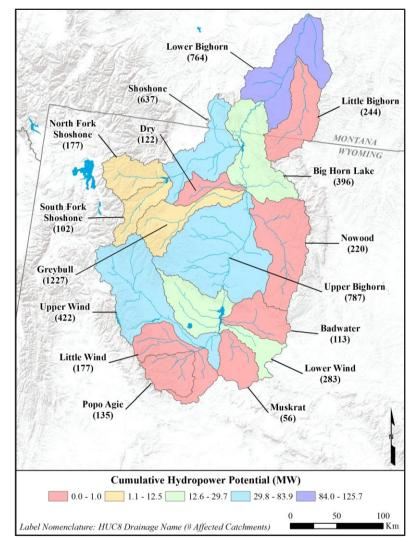


# **Indirect Opportunities at the Basin Scale**



Proudly Operated by Battelle Since 1965

- 418 MW cumulative hydropower potential in basin
  - 89% NSD
  - 8% In-canal
  - 2% NPD
  - 1% efficiency improvement at existing facilities
- Key environmental issues
  - Hydrologic disturbance
  - Impaired water quality
  - Potential canal entrainments
  - Maintaining high-quality trout fisheries

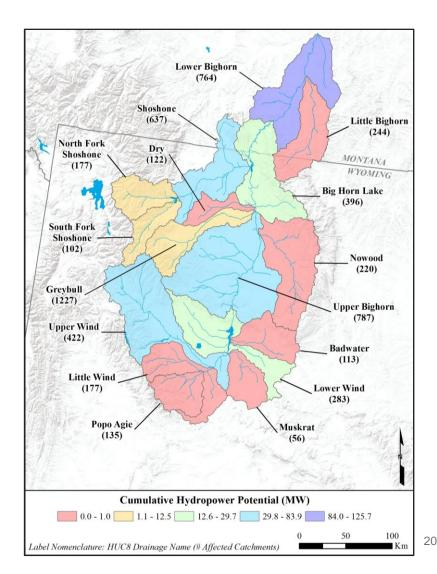


# **Indirect Opportunities by HUC-8 Drainage**



Proudly Operated by Battelle Since 1965

- Highest cumulative hydro potential in Lower Bighorn drainage
  - 92% attributed to NSD
  - May exacerbate existing levels of hydrologic disturbance
- More diverse set of potential opportunities in Shoshone drainage
  - 19% in-canal, 81% NSD sites
  - Hydrologic disturbance, highquality trout fisheries, instream flow filings, potential canal entrainments

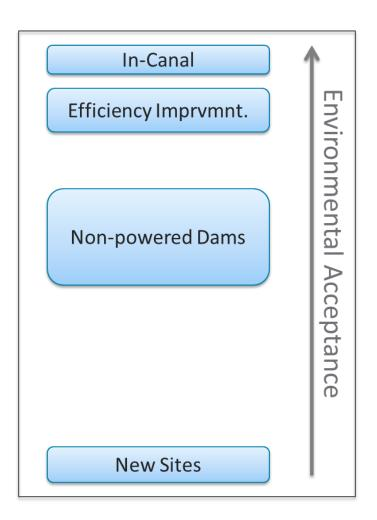


### Summary



Bulk of hydropower opportunity is in new stream reach developments

- Less tractable, but potential for new storage
- Significant potential for in-canal sites
  - Fewer complementary opportunities, but low impact
  - May not be economically viable
- Bulk of NPD opportunity represented by a single dam
  - Exclusive development rights belong to Crow Tribe







- Phase 1 assessment <u>is</u>:
  - Applicable to other basins and scalable to area of interest
  - An approach to quickly reduce scope of opportunities to focus discussion on a few
  - A framework to provide a common view of resources and challenges
- Phase 1 assessment <u>is not</u>:
  - Prescriptive suggestion for site-specific opportunities
  - Basin-wide plan for future development
  - Analysis of technical or economic feasibility

### **Group Discussion**



- Other key environmental constraints or opportunities?
- Applicability to USBR assessments of existing dams and conduits?
- New sites?
- What's Next?
- http://basin.pnnl.gov

